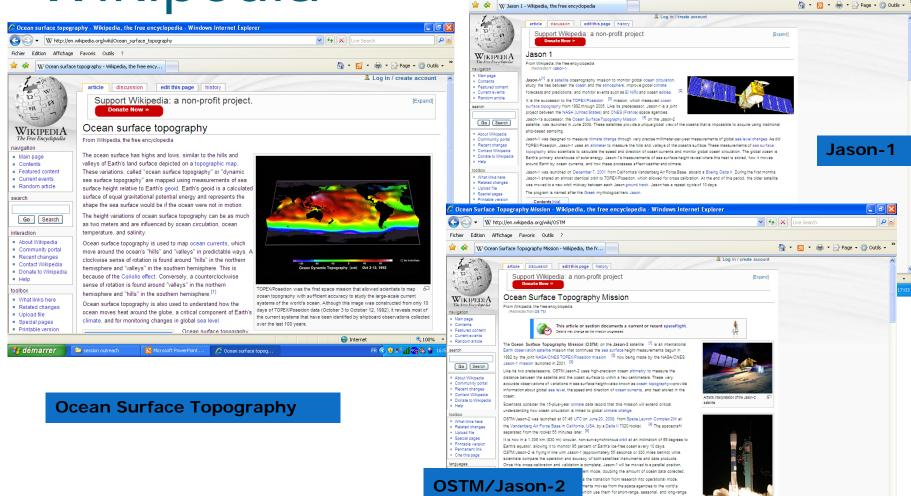


2007-2008 Highlights

- Outreach products and web pages for Jason-2/OSTM
- Continued highlights of societal benefits
- New applications videos on Aviso
- New Aviso web site (see dedicated presentation)
- New OSTM/Jason-2 web pages on NASA OST site
- 2008 wall calendar (2009 soon!)
- "Climate Day 2008" Multi-partner education event
- OST & Satellite pages in the Wikipedia
- Exhibition on Ocean in Paris (Trocadéro), organized by CNRS



Wikipedia



Jason 1 - Wikipedia, the free encyclopedia - Windows Internet Explorer

Live Search

FR 🔇 🕡 🖫 📶 🔧 😘 🚦 17:0

▼ W http://en.wikipedia.org/wiki/Jason-1

Edition Affichage Favoris Outils ?

Contents [nide]

Ocean Surface Topog...



Accordion-folded flyer

- A flyer on altimetry & applications
- Available in English, French or Spanish










 Exhibits that can be used in different venues

OSTM JASON2

- 3 separate panels, standalone or use together
- Applications Education General mission









Series of posters

 Series of applications, altimetry, and Doris posters

Pdfs available in Aviso web site

gallery




ecnes



- OSTM launch banner displayed at JPL in 6 public locations beginning 2 weeks prior to launch
- Also printed as small poster

OSTM JASON2



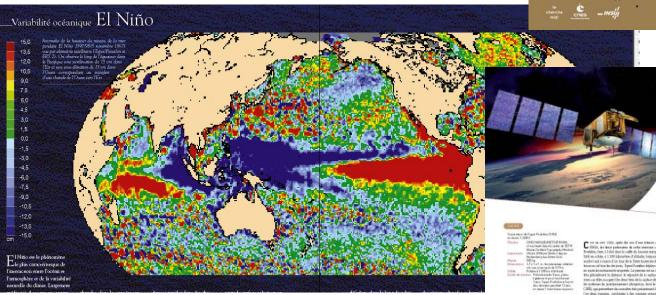


Altimetry highlighted in books

• Satellites, Cherche-Midi Ed. (A. Chabreuil, Cnes)

Book on Climate & Earth Observation, Thalès (Club des Argonautes)





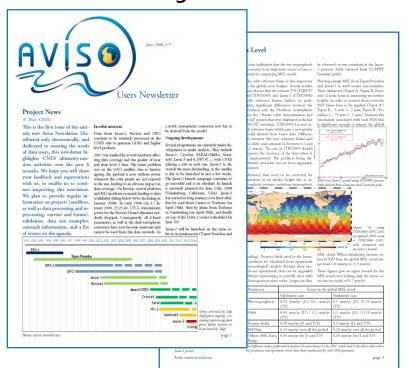
de TOPEX-**POSÉIDON** à JASON Océans sous

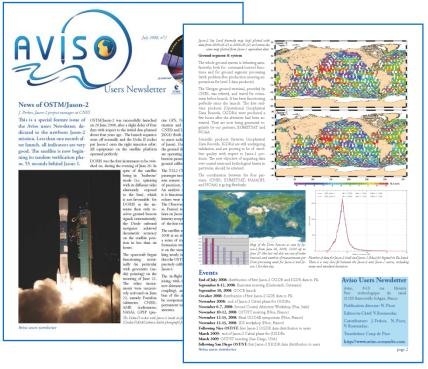
surveillance



Aviso (new) Newsletter

- Two issues of a new format of Aviso Newsletter.
- Pdf, sent by e-mail / available on the web





Another issue to be published soon



Jason-2 contest for schools

- "Un canard sur l'océan" a contest for schools to write, lay-out and publish their own newspaper on satellites and climate
- Ressources on the web, including a Desktoppublishing software





New Planned Efforts

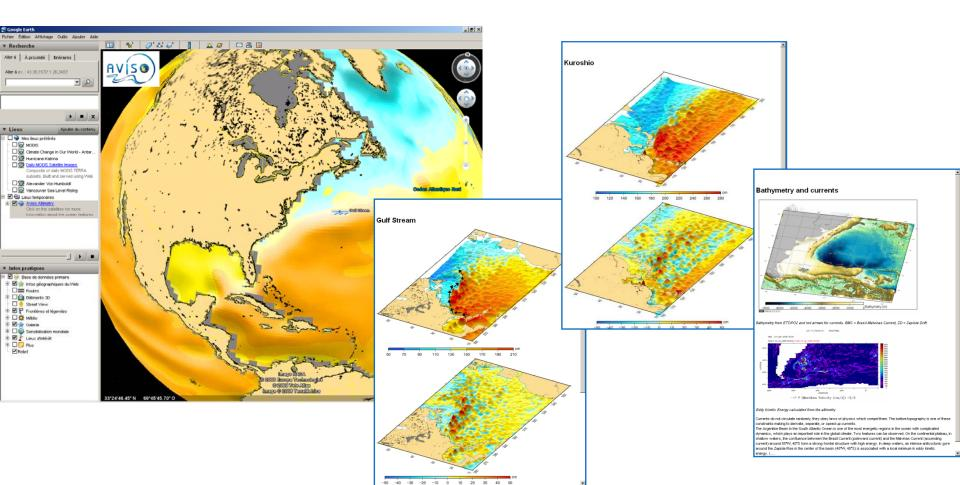
- Jason-2/OSTM Education & Public Outreach & applications outreach
- Saral & SWOT Education & Public Outreach & applications outreach
- Highlight altimetry applications, including multisensor
- Coverage of science team research and other applications on web
- "Climate Day 2009" Multi-agency, multi-partner education and public outreach event
- Argonautica 2008-2009 begins soon
- Radar altimetry tutorial and toolbox new version (http://www.altimetry.info)
- Google Earth altimetry application browser in preparation, with a series of new images



Browsing altimetry applications through Google Earth

OSTM JASON2

Using Google Earth to display images of altimetry applications





Outreach session agenda

- 11:00-11:05 Welcome & Introduction, V. Rosmorduc, M. Srinivasan
- 11:05-11:20 Argonautica: king penguins tracking (students presentation)
- 11:20-11:30 NASA's OST Web Site: Promoting OST Research M. Srinivasan
- 11:30-10:40 Ocean & Climate Literacy: JPL Outreach Update A. Richardson
- 11:40-11:55 A New Aviso Web Site V. Rosmorduc
- 11:55-12:05 India/CNES Altimetry Training Program, A. Lombard, E. Thouvenot
- 12:05-12:25 Outreach Showcase of OSTST products and activities
- *12:30* Wrap Up